

JDINING

SECTIONS OF

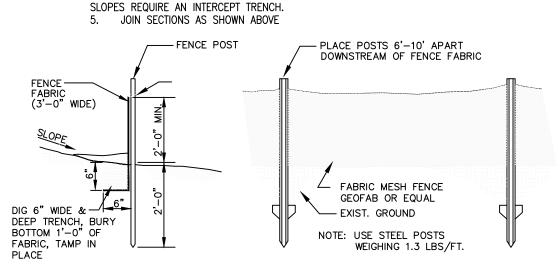
TDE-IN METHOD

> FENCING SILT FENCE DETAIL

## INSTALLATION NOTES

1. EXCAVATE A 4 INCH x 4 INCH TRENCH ALONG THE LOWER PERIMETER OF 2. UNROLL A SECTION AT A TIME AND POSITION THE POSTS AGAINST THE BACK (DOWNSTREAM) WALL OF THE TRENCH (NET SIDE AWAY FROM DIRECTION OF FLOW). 3. DRIVE THE POST INTO THE GROUND UNTIL THE NETTING IS APPROXIMATELY 2 INCHES FROM THE TRENCH BOTTOM.

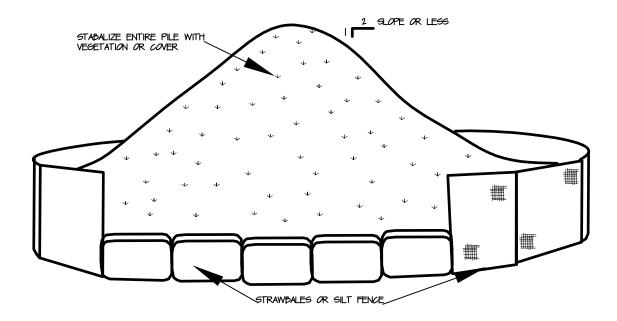
4. LAY THE TOE—IN FLAP OF FABRIC ONTO THE UNDISTURBED BOTTOM OF THE TRENCH, BACKFILL THE TRENCH AND TAMP THE SOIL. STEEPER



## SILT FENCE DETAIL

SCALE: N.T.S.

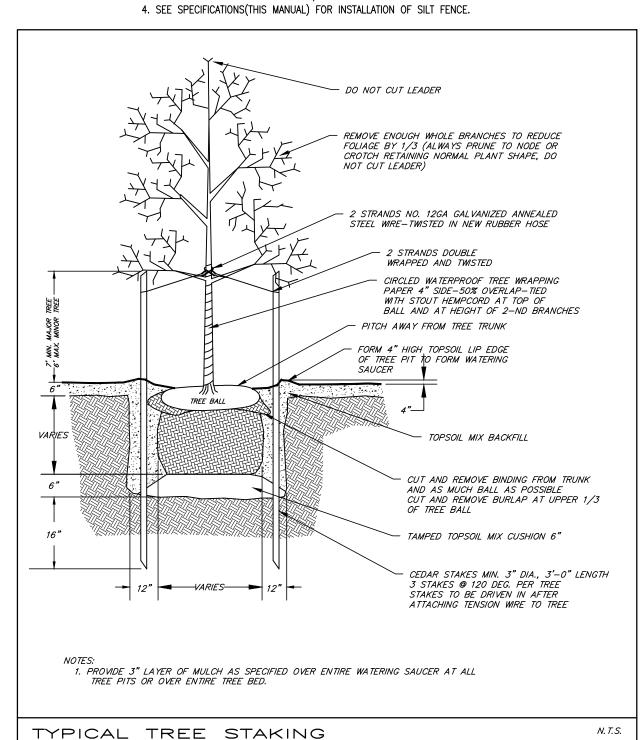
NOTE:
AT THE COMPLETION OF THE PROJECT AND AFTER SOIL STABILIZATION AND VEGETATIVE GROWTH HAVE BEEN ASSURED, THE SILT FENCE MUST BE COMPLETELY REMOVED AND THE EMBEDMENT TRENCH RESTORED TO A NATURAL CONDITION.

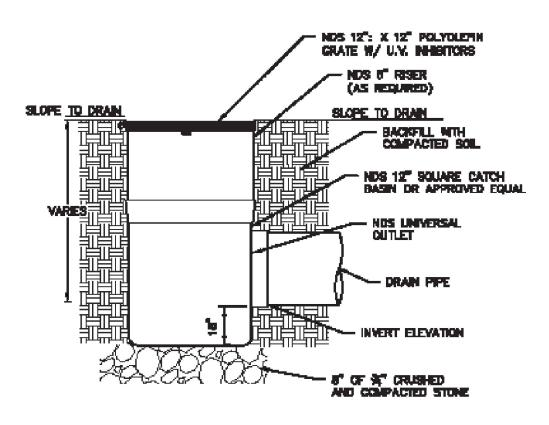


## TOPSOIL STOCKPILE

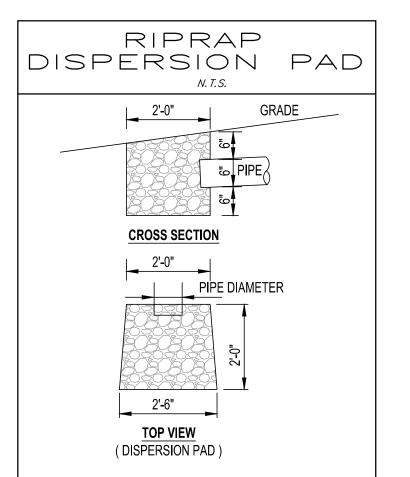
SCALE: N.T.S. **INSTALLATION NOTES:** 

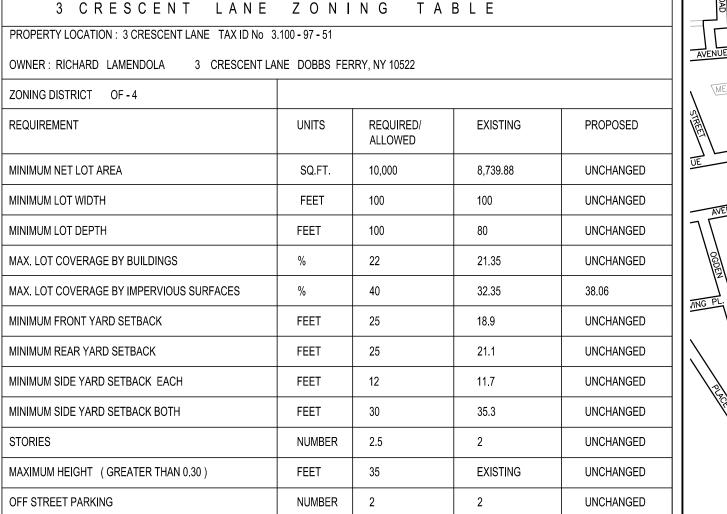
1. AREA CHOSEN FOR STOCKPILING OPERATIONS SHALL BE DRY AND STABLE. 2. MAXIMUM SLOPE OF STOCKPILE SHALL BE 1:2 3. UPON COMPLETION OF SOIL STOCKPILING, EACH PILE SHALL BE SURROUNDED WITH EITHER SILT FENCING OR STRAWBALES, THEN STABALIZED WITH VEGETATION OR COVERED.

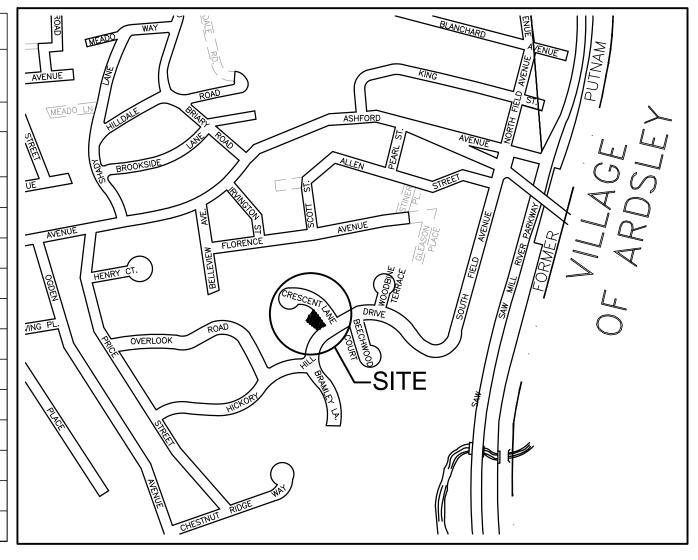


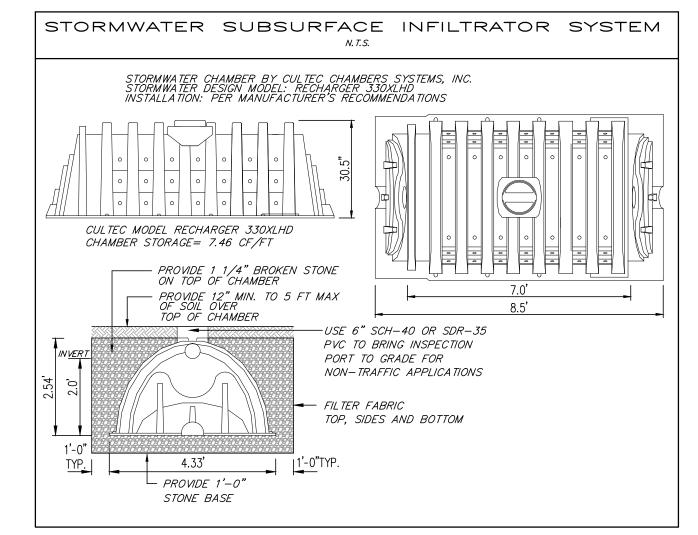


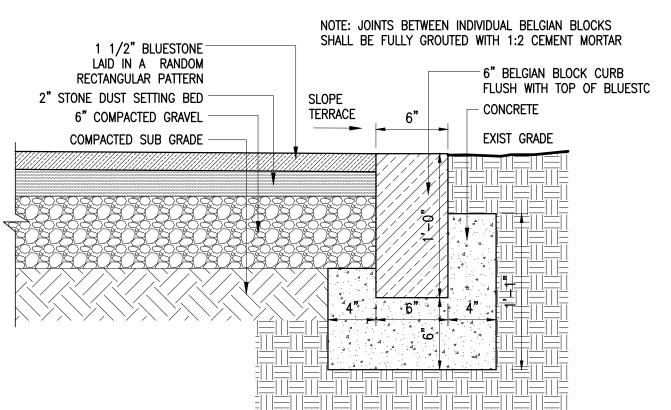
NDS SQUARE CATCH BASIN

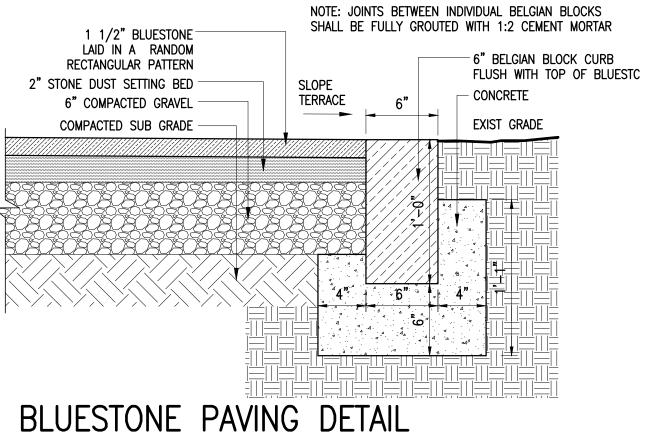


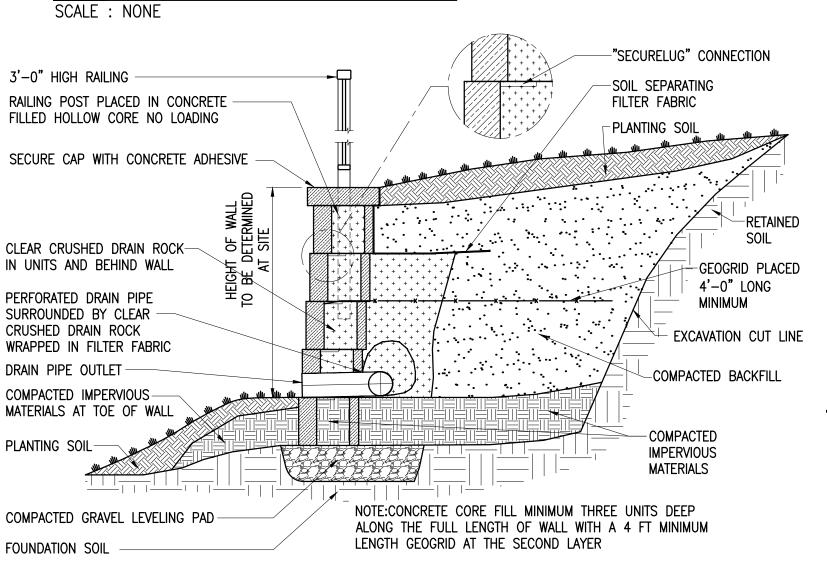










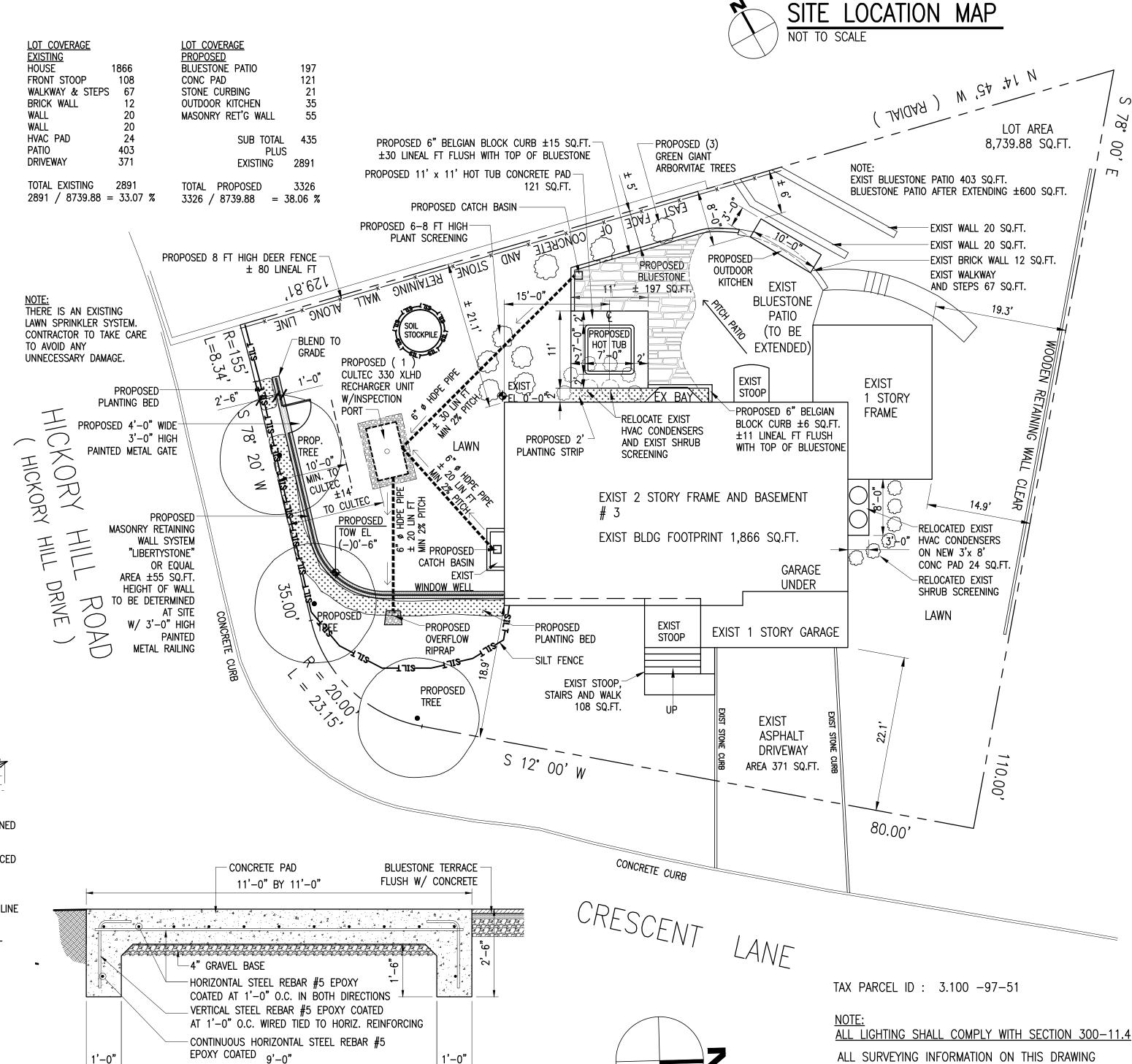


MASONRY RETAINING WALL SYSTEM DETAIL

GRAPHIC SCALE IN FEET

"LIBERTYSTONE" OR EQUAL

SCALE : 3/4" = 1'-0"



SITE PLAN


SCALE : 1" = 10'-0" GRAPHIC SCALE IN FEET

0 5 10

TUB CONCRETE PAD DETAIL

GRAPHIC SCALE IN FEET

SCALE : 1/2" = 1'-0"



## LAURA WAKEFIELD

**ARCHITECT** 329 BROADWAY DOBBS FERRY, NY 10522 TEL: 914 693 6165 N.Y.S STATE LICENSE No. 27038

IT IS A VIOLATION OF THE NEW YORK STATE FOLICATIONAL LAW FOR ANY PERSON, UNLES HE OR SHE IS ACTING UNDER THE DIRECTION OF A LICENSED ARCHITECT TO ALTER AN ITEM

ON THESE DRAWINGS IN ANY WAY

Z 

ORK

GOTHAM DESIGN

 $\geq$ 

AND COMMUNITY DEVELOPMENT LTD.

329 Broadway Dobbs Ferry, N.Y. 10522 Phone: (914) 693-5093 Fax: (914) 693-5390 email: arch329@gmail.com

ISSUED / REVISIONS PLANNING BOARD 04-15-2021 SUBMISSION

SHEET TITLE: SITE PLAN

DRAWN BY: 04-15-2021 MB SCALE: CHECKED BY: AS NOTED | PRS

IS TAKEN FROM A SURVEY DATED JUNE 17, 1998

PREPARED BY:

GERALD T. O'BUCKLEY P.L.S NEW YORK LICENSE 039834

JAMAICA, N.Y. 11432 - 2742

172-49 HENLEY ROAD

TEL. 718 658 - 7634 FAX. 718 658 - 0048 **H**-OF 1